August / , 2011

Tim Hanna, Chairperson Town of Smithville Planning Board 5219 State Hwy 41 Smithville Flats, NY 13841

RE: Subdivision

Dear Mr. Hanna:

Pursuant to Section 400 of the Town of Smithville Subdivision Regulations, enclosed is an aerial photo and tax map. Also enclosed is a copy of the deed restrictions which are proposed for the entire tract. I am the owner of the parcel to be subdivided and enclosed is a list containing names of all property owners around the property I own. The parcel to be subdivided is Town of Smithville Tax map Parcel 193.-1-22.1 (I am also subdividing Town of Oxford Tax Map Parcel 193.-1-2).

The current utilities available are electric and telephone. No new streets are proposed. I propose to divide the existing parcel into three parcels as shown on the enclosed map. I know of no reports needed from the Health Department.

For your information I am also submitting a copy of my deed. Please note the easements reserved by Norse Energy Corp USA.

I do plan on obtaining, pursuant to Section 402 (2) of the Subdivision Regulations, a field survey once I am given the green light to proceed.

The purpose of the subdivision is a possible sale of the subdivided land in the future.

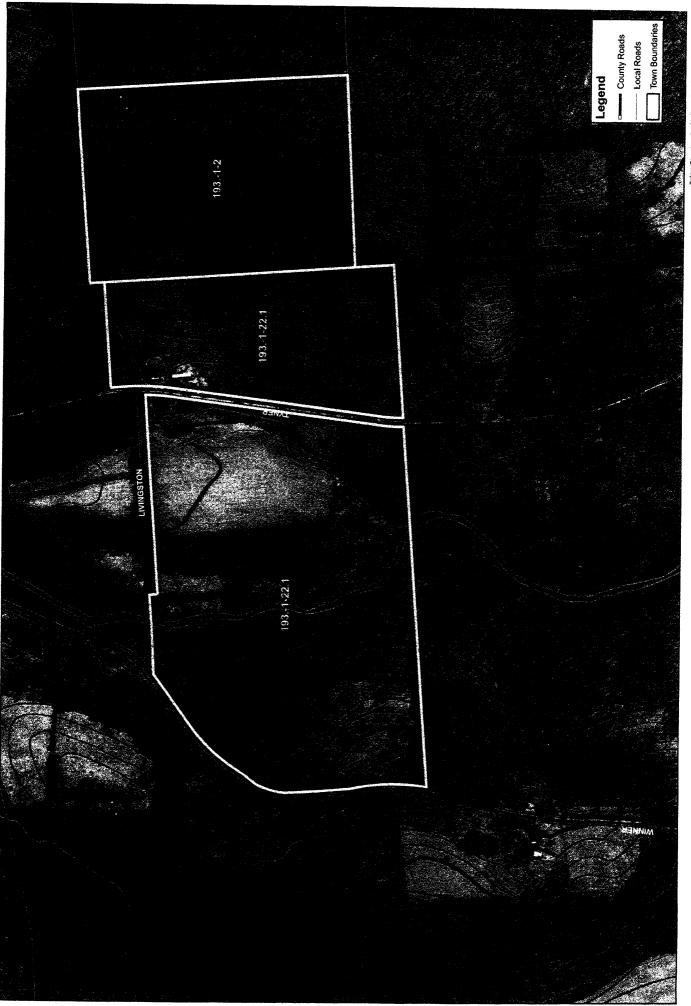
Please note that concurrently with my application to the Town of Smithville, I am also making a subdivision application with the Town of Oxford to subdivide the landlocked, contiguous parcel in Oxford identified as Town of Oxford Tax Map Parcel No. 193.-1-2. I would request that approval of the subdivision by one town be contingent and dependent on the approval by the other town. The subdivision may be referred to as the 'Lyon Subdivision'.

My attorney for this matter is Roger Monaco at PO Box 391, Oxford, NY 13830 (telephone 843-2951, fax 843-2961). He is authorized to appear as my representative in this matter.

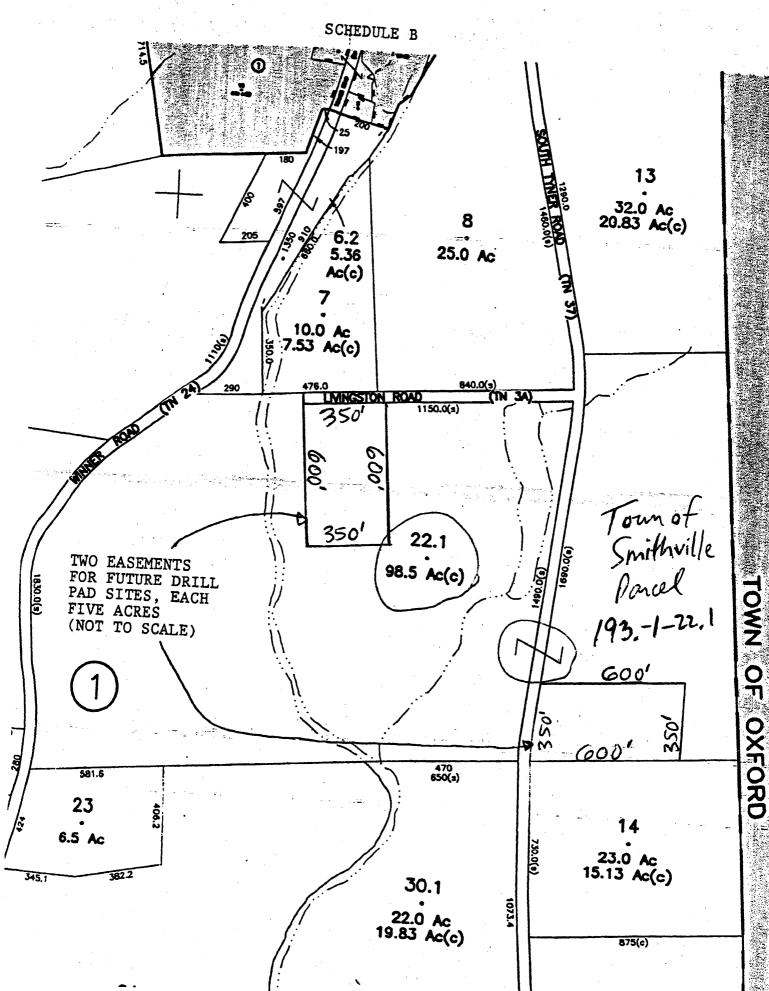
Kindly advise if you require additional information.

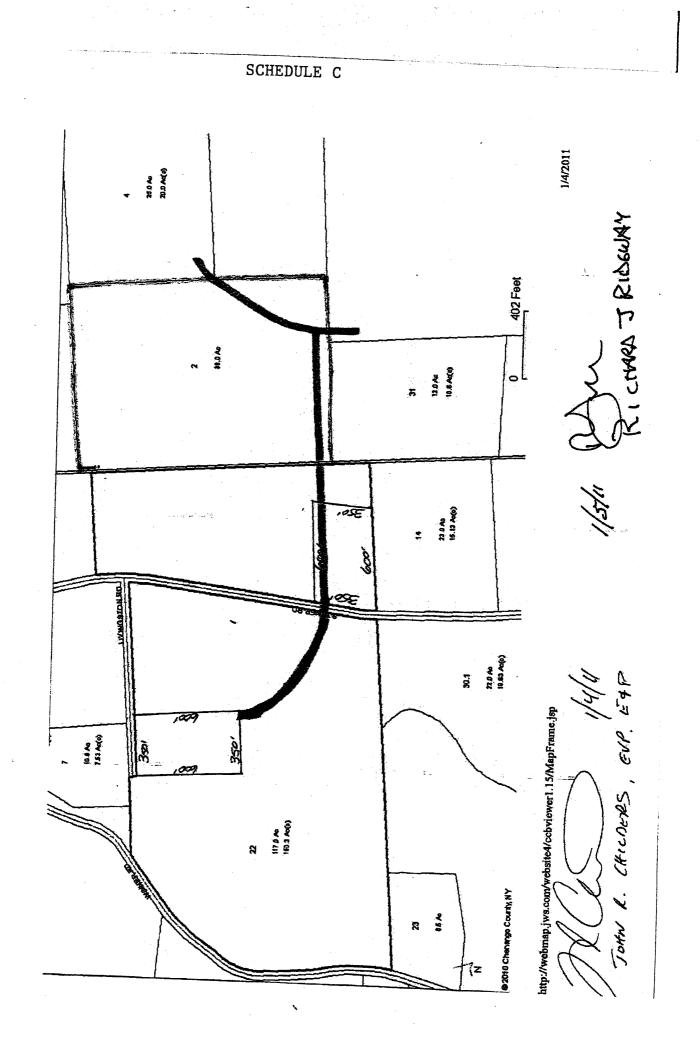
Very truly yours, Richard J. Ridgway

Towns of Smithville/Oxford Tax # 193.-1-22.1 and 193.-1-2



1 inch = 550 feet





Cirollo Armanda O. R. Lando	-22.1 Parcel No.			
Cirello, Armando O. & Jeanne C. Beauchamp, Peter John & Lisa Marie Giegold, James P. & Lori L. SanMartin, Jose & Carmen Wakeman, Dale A. & Christine Centabar, Cathy Seymour, John Hoppe, Timothy P. & Nancy Jean Mason, Paul L. & Janis F. Loson, Colin L.	1931-6.1 1931-6.2 1931-7 1931-8 1931-13 1931-14			
		1931-22.2		
		1931-23 1932-24 1931-30.1		
			Centabar, Cathy (Oxford)	1931-31
			IST OF PROPERTY OWNERS SURROUNDING OWN OF OXFORD TAX MAP PARCEL 1931-2	
		<u>Owner</u>	Parcel No.	
	Backus, Thomas M. & Melissa M.	1931-1		
	egar, Alfred & Martha	1931-2		
	arey, Dennis R. & Tina S.	1931-3		
	1931-3 1931-3.1			
Carey, Dennis R. & Tina S. Centabar, Cathy cudder, Henry C. & Carey, Dennis R.				